LAKESHORE RESERVATION TRAIL PAVING

SHEET INDEX

TITLE SHEET SITE PLAN



PROJECT NUMBER 2024-013

LAKESHORE RESERVATION

4799 LOCKWOOD ROAD **PERRY, OH 44081**

MARCH 8, 2024



LOCATION MAP

OWNER

LAKE METROPARKS (LMP) 11211 SPEAR ROAD, CONCORD TOWNSHIP, OHIO 44077 PH: 440.639.7275 FAX: 440.639.9126

OFFICIALS

LAKE COUNTY PROBATE JUDGE: MARK J. BARTOLOTTA

LAKE METROPARKS BOARD OF PARK COMMISSIONERS: GRETCHEN SKOK DISANTO JOHN C. REDMOND FRANK J. POLIVKA

EXECUTIVE DIRECTOR: PAUL PALAGYI

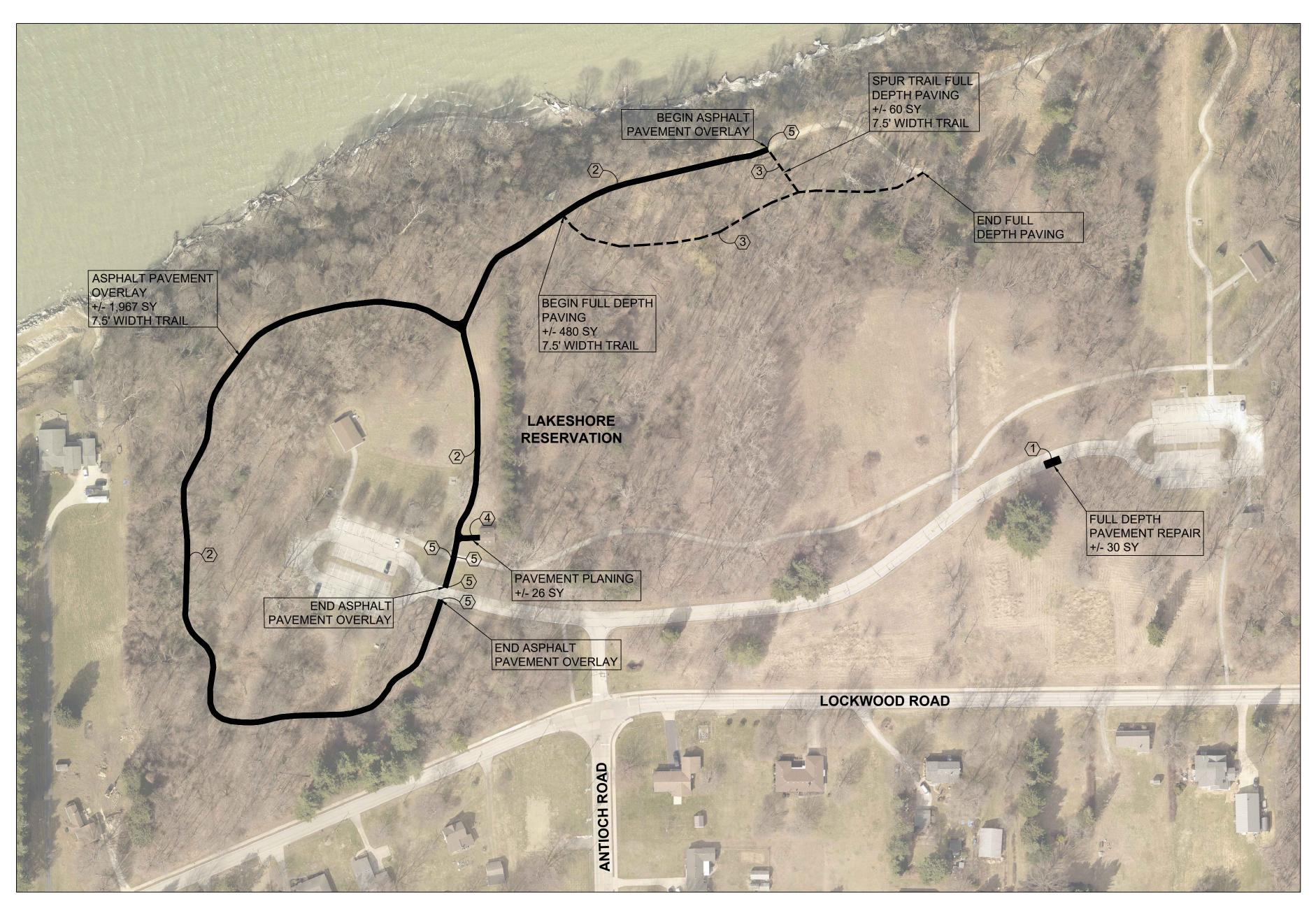
OWNER REPRESENTATIVE

SETH OLDHAM PARK PLANNER PH: 440.639.7275 FAX: 440.639.9126 SOLDHAM@LAKEMETROPARKS.COM WWW.LAKEMETROPARKS.COM

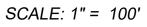
PROJECT DESCRIPTION: THIS PROJECT IS LOCATED AT LAKE METROPARKS LAKESHORE RESERVATION PROPERTY IN THE VILLAGE OF PERRY, LAKE COUNTY, OHIO. THIS PROJECT CONSISTS OF ASPHALT PAVEMENT REPAIR, ASPHALT PAVEMENT PLANING, INSTALLATION OF ASPHALT PAVEMENT COURSES, BERMING, SEEDING & MULCHING, AND OTHER MISCELLANEOUS RELATED ITEMS OF WORK. THE CONTRACTOR IS RESPONSIBLE FOR BEING FAMILIARIZED WITH EXISTING SITE CONDITIONS AND FOR VERIFYING ALL FIELD MEASUREMENTS.

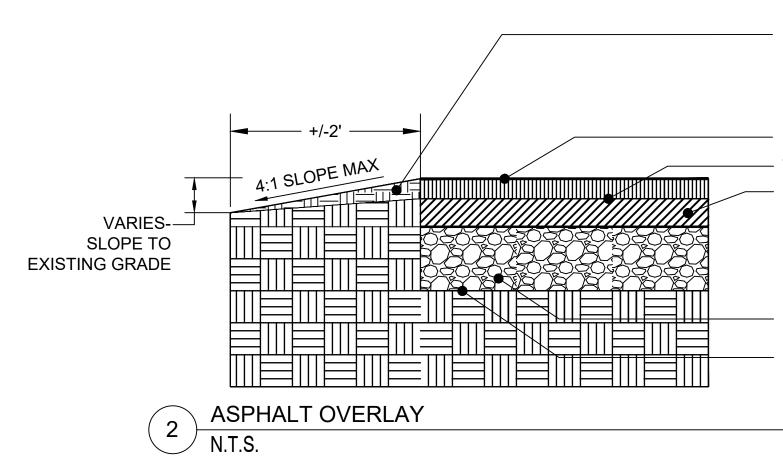
VATION

ESHORE RESERV









ODOT #653-Screened Topsoil Furnished & Placed Around All Edge, ODOT #659-Seed/Mulch Around All Edges, Use EZ-Straw or Approved Equal as Mulching Material ODOT #448 (1.5" Uniform Compacted Depth) Tack Coat Existing Asphalt

Existing Aggregate

Compacted Subgrade

- meet flush.

